

Harbour Premises (illustrative plans)

These are the "illustrative plans" referred to in articles 11(2) - (4) of the Chichester Harbour Revision Order 2025 showing, for illustrative purposes, the extent of the "harbour premises" referred to in article 2 of that Order.

Figure 1: Harbour Premises

Area of Interest

Harbour Premises (illustrative plans)

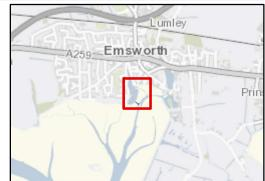
These are the "illustrative plans" referred to in articles 11(2) - (4) of the Chichester Harbour Revision Order 2025 showing, for illustrative purposes, the extent of the "harbour premises" referred to in article 2 of that Order.



© Crown copyright and database rights 2020. Ordnance Survey 100026316.

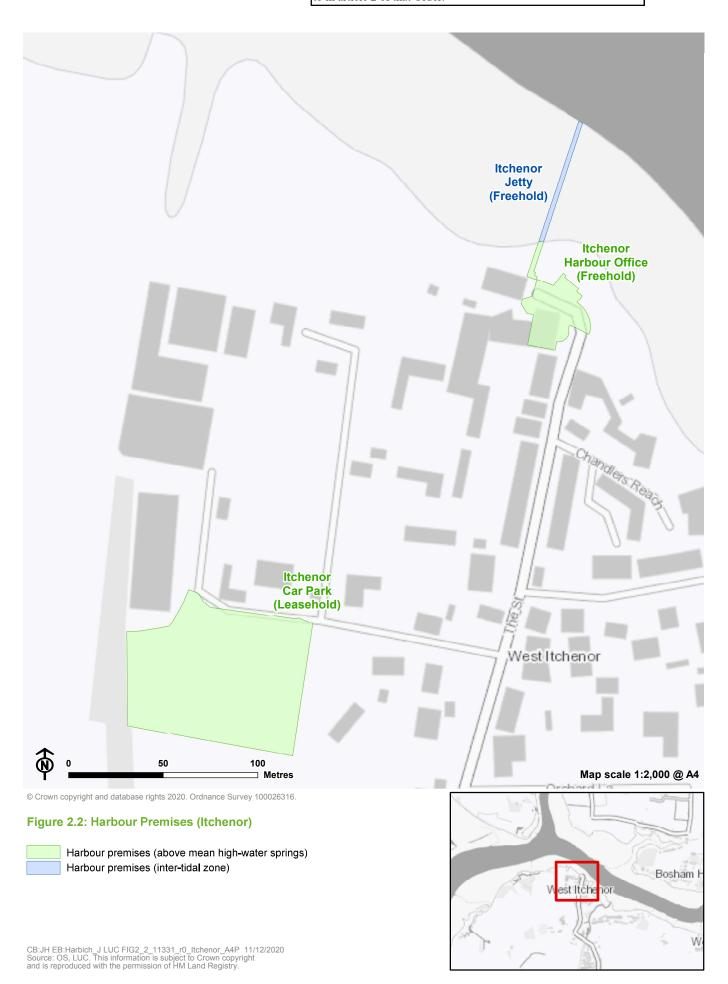
Figure 2.1: Harbour Premises (Emsworth)

Harbour premises (above mean high-water springs)
Harbour premises (inter-tidal zone)



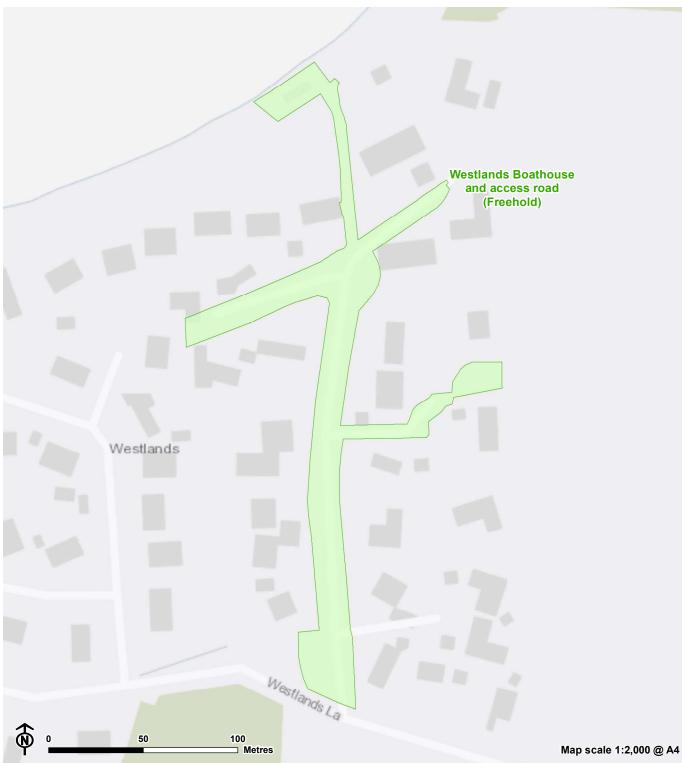
Harbour Premises (illustrative plans)

These are the "illustrative plans" referred to in articles 11(2) - (4) of the Chichester Harbour Revision Order 2025 showing, for illustrative purposes, the extent of the "harbour premises" referred to in article 2 of that Order.



Harbour Premises (illustrative plans)

These are the "illustrative plans" referred to in articles 11(2) - (4) of the Chichester Harbour Revision Order 2025 showing, for illustrative purposes, the extent of the "harbour premises" referred to in article 2 of that Order.



© Crown copyright and database rights 2020. Ordnance Survey 100026316.

Figure 2.3: Harbour Premises (Westlands)

Harbour premises (above mean high-water springs)



Harbour Premises (illustrative plans)

These are the "illustrative plans" referred to in articles 11(2) - (4) of the Chichester Harbour Revision Order 2025 showing, for illustrative purposes, the extent of the "harbour premises" referred to in article 2 of that Order.



© Crown copyright and database rights 2020. Ordnance Survey 100026316.

Figure 2.4: Harbour Premises (Dell Quay)

Harbour premises (above mean high-water springs)
Harbour premises (inter-tidal zone)

